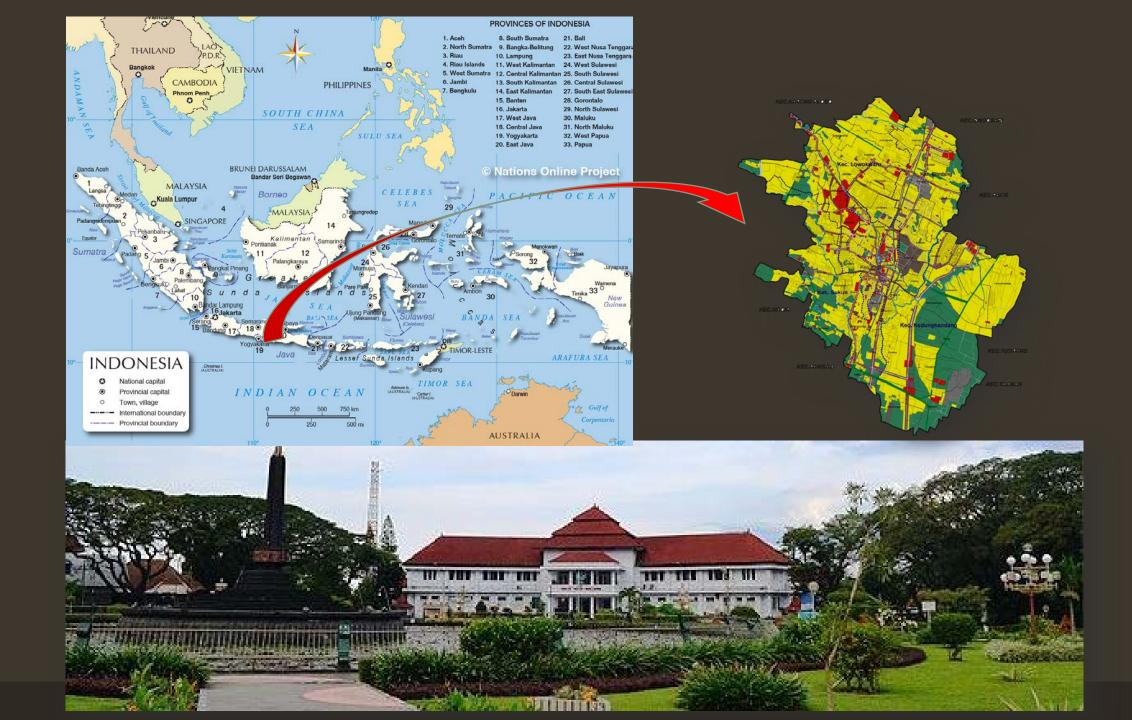


Beautiful Malang

Malang City Environmental Board by Arif Dermawan




Malang at a glance

• Mayor : H. Moch. Anton

• Area : 110,056 square km

Around 440 – 667 m above the sea

• Population (Census 2010): 895.338++





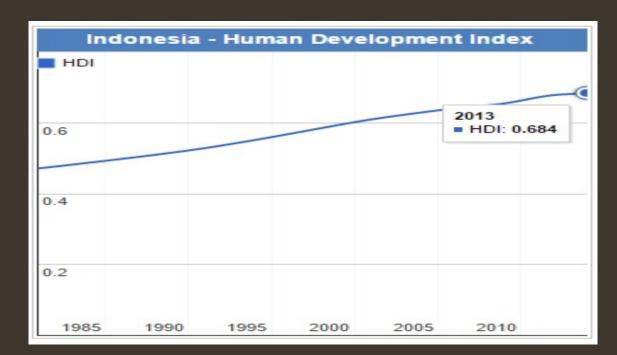
Statistics:

• Economic growth:

Increasing from 5,86% (2004) to 7,3% (2013)

Human Development Indexes

Increasing from 68,33 (2003) to 77,83 (2011)



Malang Go Low Carbon City

Localising SDGs



Reliable DATA





Measurement
Reporting
Verification
(MRV)

6 Challenges are likely to face when they practice MRV schemes:

- 1. Data
- 2. Technical Capacity
- 3. Institutional system
- 4. Funding
- 5. Human resources
- 6. Awareness

Consistently keeping track of Parties' emissions and actions is key to build transparency and confidence in the climate regime. Furthermore, many instruments to combat climate change only function when reliable data is available

Malang it is commonly known as "Education City":

= 269 schools

```
• Elementary school (SD)
```

- $Junior\ high\ school\ (SMP)$ = $97\ schools$
- Senior high school (SMA) = 44 schools
- Vocational high school (SMK) = 51schools
- Religion Elementary school (MI) = 50 schools
- Religion Junior High school (MTs) = 25 schools
- Religion Senior High school (MA) = 15 schools
- Total = 551 schools
- More than 60 University and College



Malang city solves TWO issues (Data and Awareness) in ONE action

Green data collection by school community



Malang city is holding environment DATA collection activities, INVOLVING schools community, to obtain data supporting the realization of Low Carbon City



"A city is more civilized not because it has highways but because children can play easily and safely"

Thank you... Best regards from Beautiful Malang

